

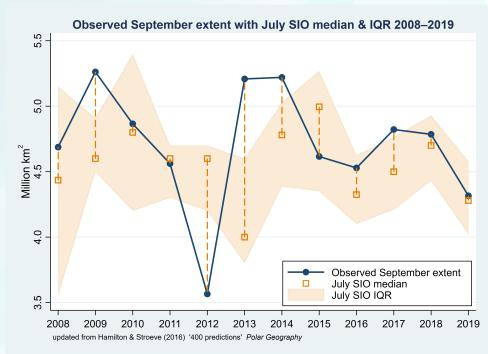
1-slide, 1-minute summary

1	Hamilton, Larry	Univ. New Hampshire	Sea Ice Outlook meta-analysis
2	Hamilton, Larry		Public knowledge & perceptions about the Arctic
3	Bushuk, Mitchell	NOAA/GFDL	Seasonal Sea Ice Prediction Efforts at the NOAA Geophysical Fluid Dynamics Laboratory (GFDL)
4	Cullather, Richard	NASA/GSFC/U.Maryland	NASA GMAO S2S
5	Horvath, Sean	UC Boulder	Understanding the spatial and temporal variability and predictability of Artic sea ice attributes through statistical modeling.
6	Bitz, Cecilia	UW	Assesing SIO regional skill (Bitz & BW)
7	DuVivier, Alice	UCAR	The CICE Consortium
8	Ding, Qinghua	UCSB	A mechanism coupling sea ice, ocean and atmosphere in Arctic summer
9	Li,Zhe	UCSB	Arctic atmosphere – sea ice – ocean interaction
10	Baxter, Ian	UCSB	How tropical Pacific surface cooling contributed to accelerated sea ice melt from 2007 to 2012 as ice is thinned by anthropogenic forcing
11	Jones, Joshua	UAF	Alaska Arctic Observatory and Knowledge Hub
12	Lee, Olivia	UAF	Northern Bering/ Chukchi Sea Food Security & Sea Ice
13	Jackie Clement- Kinney, Jackie	Naval Postgraduate School	On the importance of Arctic pelagic phytoplankton blooms beneath a thinning sea ice regime
14	Katelyn Hertel	Citizen Scientist	Unicode Unicorns – a Hackathon Team



Sea Ice Outlook meta-analysis

- From 2008 through 2019 the Sea Ice Outlook (SIO) gathered >900 predictions of September sea ice extent.
- Ensemble predictions are good in some years, poor in others— patterns of success & failure are informative.
- New, improved prediction methods tested each year.
- 3+ articles; contact <u>Lawrence.Hamilton@unh.edu</u>





Public knowledge & perceptions about the Arctic

- Surveys test general-public knowledge & perceptions.
- >10,000 interviews 2006–2019 find 2 kinds of knowledge:
 - Questions answered based on beliefs about global warming
 - Others just physical-world knowledge
- Important for science communication & knowledge assessment.
- 7+ articles; contact Lawrence.Hamilton@unh.edu

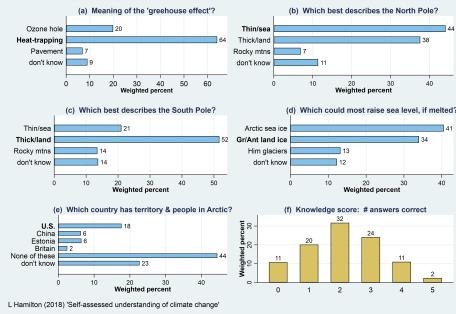


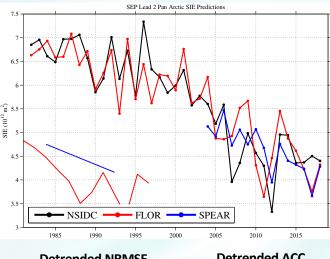
Figure 2: Basic knowledge questions

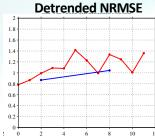


1-slide, 1-minute summary

Seasonal Sea Ice Prediction Efforts at the NOAA **Geophysical Fluid Dynamics Laboratory (GFDL)**

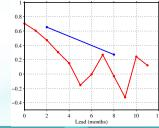
- Producing seasonal sea-ice predictions on the first of each month with GFDL-FLOR. Submitting predictions each month to the SIPN2 portal as well as the September Sea Ice Outlook.
- Current research focus on:
 - Sea ice data assimilation (Yongfei Zhang, Tues 16:00-18:00pm, Moscone South Poster Hall, C23D-1571)
 - Inherent regional sea ice predictability (Mitch Bushuk, Tues 10:20-10:35, Moscone West 2003 L2, C22B-01)
 - Development of new GFDL-SPEAR seasonal prediction system (Feiyu Lu, Tues 8:00-12:20, Moscone South Poster Hall, A21H-2733)
- We are interested in doing detailed comparisons with other prediction systems! E-mail: mitchell.bushuk@noaa.gov





Lead (months)





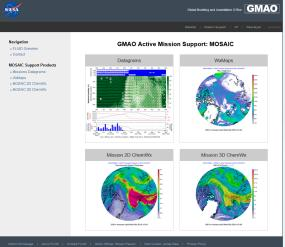


NASA GMAO S2S

- Over last ~3 yr, experimental SIO forecasts incorporating CryoSat2-derived ice thickness. This year we used a prototype for new model – good results.
- Development of Version 3 model & LETKF ODAS for 2020: GEOS Icarus ("I"), MOM-5 @ ¼° ocn & ½° atm 40 ensemble members to 2 months, then proportional cluster sampling yields 10 members out to 9 months.

→ GEOS NWP model page provides weather, aerosol & chemistry forecasts for the MOSAiC location.

https://fluid.nccs.nasa.gov/missions/mission_MOSA https://gmao.gsfc.nasa.gov/

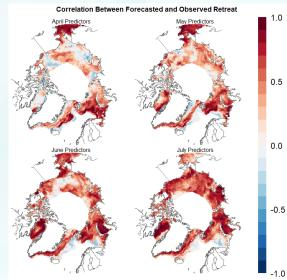




1-slide, 1-minute summary

Understanding the spatial and temporal variability and predictability of Artic sea ice attributes through statistical modeling. Sean Horvath, PhD Candidate, CU Boulder/NSIDC

- Use statistical models to better understand how attributes of sea ice (e.g. melt onset, date of retreat/freeze-up, etc.) are changing across space and time.
- A seasonal forecast model for predicting the timing of sea ice retreat across the marginal ice zone.
- Defending this spring, looking for a post-doc position...
- sean.horvath@colorado.edu

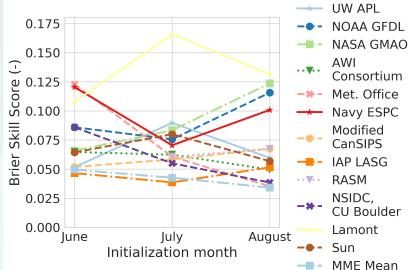




1-slide, 1-minute summary

Assesing SIO regional skill (Bitz & BW)

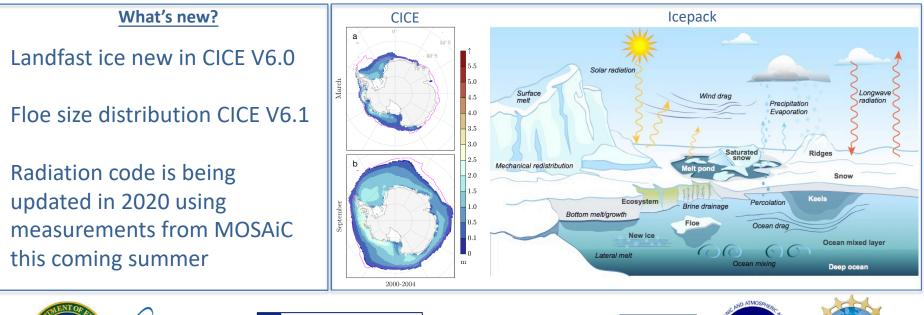
- What is skill of regional forecasts in SIO? We use the forecasts of Sea Ice Probability (SIP) and their skill (quantified with the Brier skill score) to answer this question
- In 2019, regional forecast skill is highly variable across different models, only modest at best improvement from June to August, even deterioration in some models.
- More in post-season report, SIPN portal (<u>https://atmos.washington.edu/sipn/</u>) and Wayand et al, 2019





Alice DuVivier, National Center for Atmospheric Research - duvivier@ucar.edu

Available on GitHub at https://github.com/CICE-Consortium











Environment Canada

U.S. NAVA





1-slide, 1-minute summary

A mechanism coupling sea ice, ocean and atmosphere in Arctic summer

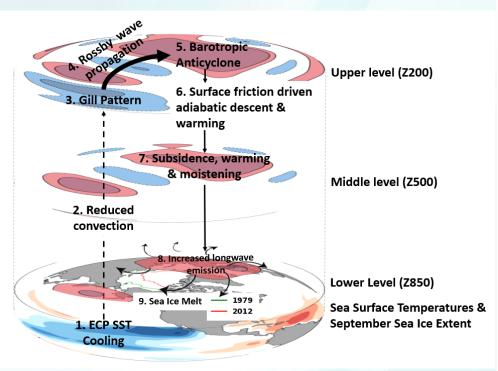
Qinghua Ding @UCSB

Teleconnections between Arctic circulation with remote drivers: why observations disagree on this and models seem to be inconsistent in reproducing observed patterns

local atmosphere-sea ice relationship in JJA: How to understand its causality? How well do models replicate this relationship?

Roles of clouds ad their interactions with other systems (atmosphere, sea ice, sea state, boundary layer, precipitation, energy fluxes etc.)

Feedbacks of Arctic warming to the lower latitudes in summer and winter: how to tease apart factors and outcomes?



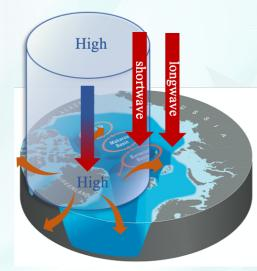
Baxter et al. 2019 (J. Clim)



1-slide, 1-minute summary

[Arctic atmosphere – sea ice – ocean interaction]

- Link the sea ice and upper ocean heat content change with atmospheric internal circulation in the Arctic
- The atmosphere-drive ocean heat content largely influence sea ice area and thickness and delay the melting season
- I'm also interested in exploring whether different large ensemble models can capture atmosphere – sea ice – ocean coupled physical processes well, and why?



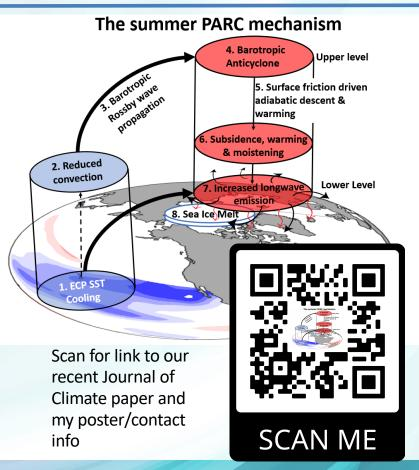
• Email: zhe_li@ucsb.edu



How tropical Pacific surface cooling contributed to accelerated sea ice melt from 2007 to 2012 as ice is thinned by anthropogenic forcing

Ian Baxter (UCSB)

- My research has focused on the influence of tropical-Arctic teleconnections on September Arctic sea-ice decline.
- I'm currently looking at the relationship between clouds, circulation, and sea ice
- I'm interested in discussing more about polar clouds and radiation, so if there is anyone that would like to chat let me know!
- Email: itbaxter@ucsb.edu





1-slide, 1-minute summary

Alaska Arctic Observatory and Knowledge Hub

- Local, Indigenous Experts make environmental, oceanographic, and wildlife observations and comment on the conditions
- Unique perspective on Arctic change at the community scale from community members
- The database of observations contribute to other studies in the Alaska Arctic coast area with local observations
- <u>https://arctic-aok.org</u> Contact: Josh Jones jmjones8@Alaska.edu

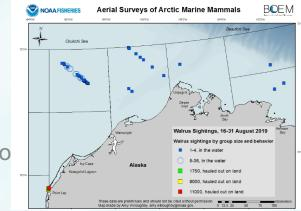


ALASKA ARCTIC OBSERVATORY AND KNOWLEDGE HUB



Northern Bering/ Chukchi Sea Food Security & Sea Ice

- How is changing sea ice affecting marine mammal habitat, behavior, distributions? (also birds/ harmful algal blooms)
- Difficult to predict scales of marine mammal responses
 - Walruses moving farther east; bowhead whales hard to find in Fall 2019 hunt
- Interest in sub-seasonal scale ice predictions & nearshore ice conditions
 - Olivia Lee <u>oalee@alaska.edu</u> (936) 333-7239





International Arctic Research Center University of Alaska Fairbanks



1-slide, 1-minute summary

On the importance of Arctic pelagic phytoplankton blooms beneath a thinning sea ice regime

- Quantifying the primary production beneath sea ice
- 63% of primary production in the Central Arctic is found beneath sea ice that is ≥ 50% concentration in our model results
- We would like to collaborate with people looking at melt pond optics and observations of under ice production.
- Jackie Clement Kinney: jlclemen@nps.edu




Unicode Unicorns – a Hackathon Team

Project: For Your Ice Only Katelyn Hertel and Kelby Stockstill

Project Overview

 For Your Ice Only attempts to accurately calculate Sea Ice area in the Arctic Ocean. Microwave sensed concentration values can't differentiate between open water and surface melt, by pulling in weather data we correct that.



Overview Continued

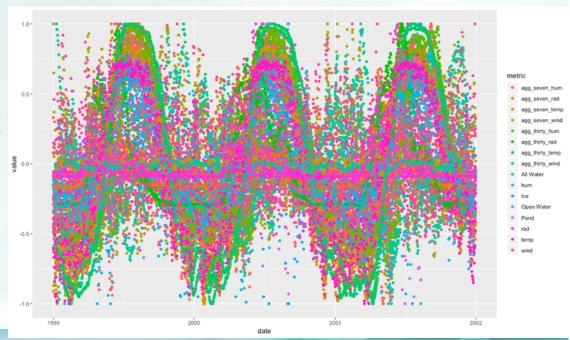
- We gathered weather data from the weather api Meteomatics and paired it with processed high resolution images from the GFL/USGS that were available from the NSIDC and we calculated various aggregations of that weather data and then evaluated it's performance in predicting open water using step-wise linear regressions.
- We aimed to predict the open water in the Arctic Ocean at any given time in history.
- We ended up with a model that used the measurement of all water from what the NSIDC published, plus the 7 day aggregate of temperature and the 30 day aggregate of humidity that could predict what amount was actual open water with an R squared value of 0.892 (1 is perfect).

https://www.youtube.com/wa tch?time continue=30&v=1Z 7JiH1QPyw&feature=emb tit

le

30 Second Video and Visualization of Weather Data in aggregate form

https://www.youtube.com/watch?ti me_continue=30&v=1Z7JiH1QPyw &feature=emb_title





1-slide, 1-minute summary

1	Hamilton, Larry	Univ. New Hampshire	Sea Ice Outlook meta-analysis
2	Hamilton, Larry		Public knowledge & perceptions about the Arctic
3	Bushuk, Mitchell	NOAA/GFDL	Seasonal Sea Ice Prediction Efforts at the NOAA Geophysical Fluid Dynamics Laboratory (GFDL)
4	Cullather, Richard	NASA/GSFC/U.Maryland	NASA GMAO S2S
5	Horvath, Sean	UC Boulder	Understanding the spatial and temporal variability and predictability of Artic sea ice attributes through statistical modeling.
6	Bitz, Cecilia	UW	Assesing SIO regional skill (Bitz & BW)
7	DuVivier, Alice	UCAR	The CICE Consortium
8	Ding, Qinghua	UCSB	A mechanism coupling sea ice, ocean and atmosphere in Arctic summer
9	Li,Zhe	UCSB	Arctic atmosphere – sea ice – ocean interaction
10	Baxter, Ian	UCSB	How tropical Pacific surface cooling contributed to accelerated sea ice melt from 2007 to 2012 as ice is thinned by anthropogenic forcing
11	Jones, Joshua	UAF	Alaska Arctic Observatory and Knowledge Hub
12	Lee, Olivia	UAF	Northern Bering/ Chukchi Sea Food Security & Sea Ice
13	Jackie Clement- Kinney, Jackie	Naval Postgraduate School	On the importance of Arctic pelagic phytoplankton blooms beneath a thinning sea ice regime



1-slide, 1-minute summary

1	Hamilton, Larry	Univ. New Hampshire	Sea Ice Outlook meta-analysis
2	Hamilton, Larry		Public knowledge & perceptions about the Arctic
3	Bushuk, Mitchell	NOAA/GFDL	Seasonal Sea Ice Prediction Efforts at the NOAA Geophysical Fluid Dynamics Laboratory (GFDL)
4	Cullather, Richard	NASA/GSFC/U.Maryland	NASA GMAO S2S
5	Horvath, Sean	UC Boulder	Understanding the spatial and temporal variability and predictability of Artic sea ice attributes through statistical modeling.
6	Bitz, Cecilia	UW	Assesing SIO regional skill (Bitz & BW)
7	DuVivier, Alice	UCAR	The CICE Consortium
8	Ding, Qinghua	UCSB	A mechanism coupling sea ice, ocean and atmosphere in Arctic summer
9	Li,Zhe	UCSB	Arctic atmosphere – sea ice – ocean interaction
10	Baxter, Ian	UCSB	How tropical Pacific surface cooling contributed to accelerated sea ice melt from 2007 to 2012 as ice is thinned by anthropogenic forcing
11	Jones, Joshua	UAF	Alaska Arctic Observatory and Knowledge Hub
12	Lee, Olivia	UAF	Northern Bering/ Chukchi Sea Food Security & Sea Ice
13	Jackie Clement- Kinney, Jackie	Naval Postgraduate School	On the importance of Arctic pelagic phytoplankton blooms beneath a thinning sea ice regime
14	Katelyn Hertel	Citizen Scientist	Unicode Unicorns – a Hackathon Team